

India Meteorological Department (Ministry of Earth Sciences)

BULLETIN NO. 67 (ARB/01/2023)

TIME OF ISSUE: 1730 HOURS IST DATED: 14.06.2023

FROM: INDIA METEOROLOGICAL DEPARTMENT (FAX NO. 24643965/24699216/24623220)

TO: CONTROL ROOM, NDM, MINISTRY OF HOME AFFAIRS (FAX.NO. 23093750)

CONTROL ROOM NDMA (FAX.NO. 26701729)

CABINET SECRETARIAT (FAX.NO.23012284, 23018638)

PS TO HON'BLE MINISTER FOR S & T AND EARTH SCIENCES (FAX NO.23316745)

SECRETARY, MOES (FAX NO. 24629777)

H.Q. (INTEGRATED DEFENCE STAFF AND CDS) (FAX NO. 23005137/23005147)

DIRECTOR GENERAL, DOORDARSHAN (23385843)

DIRECTOR GENERAL, AIR (23421105, 23421219)

PIB MOES (FAX NO. 23389042)

UNI (FAX NO. 23355841)

D.G. NATIONAL DISASTER RESPONSE FORCE (NDRF) (FAX NO. 26105912, 2436 3260)

DIRECTOR, PUNCTUALITY, INDIAN RAILWAYS (FAX NO. 23388503)

CHIEF SECRETARY, KERALA (FAX NO. 0471-2327176)

ADMINISTRATOR, LAKSHADWEEP ISLANDS (FAX NO. 0413-262184)

CHIEF SECRETARY, TAMILNADU (FAX NO. 044-25672304)

CHIEF SECRETARY, GOA (FAX NO. 0832-2415201)

CHIEF SECRETARY, KARNATAKA (FAX NO. 080-22258913)

CHIEF SECRETARY, MAHARASHTRA (FAX NO. 022- 22028594)

CHIEF SECRETARY, GUJARAT (FAX NO. 079-23250305)

CHIEF SECRETARY, DAMAN & DIU (FAX NO. 0260-2230775)

CHIEF SECRETARY, DADRA & NAGAR HAVELI (FAX NO. 0260-2645466)

Sub: Very Severe Cyclonic Storm "Biparjoy" (pronounced as "Biporjoy") over Northeast Arabian Sea: Cyclone Warning for Saurashtra & Kutch Coasts (Red Message)

The Very Severe Cyclonic Storm "Biparjoy" (pronounced as "Biporjoy") over Northeast Arabian Sea moved nearly northeastward during past 6-hours and lay centered at 1430 hours IST of today, the 14th June, 2023 over the same region near latitude 21.9°N and longitude 66.5°E, about 260 km southwest of Jakhau Port (Gujarat), 270 km west-southwest of Devbhumi Dwarka, 280 km west-southwest of Naliya, 330 km west of Porbandar, and 340 km south-southwest of Karachi (Pakistan).

It would continue to move nearly northeastwards and cross Saurashtra & Kutch and adjoining Pakistan coasts between Mandvi (Gujarat) and Karachi (Pakistan) near Jakhau Port (Gujarat) by evening of 15th June as a very severe cyclonic storm with maximum sustained wind speed of 125-135 kmph gusting to 150 kmph.

Forecast track and intensity are given below:

1 oreside track and interiorly are given below.				
Date/Time(IST)	Position	Maximum sustained surface		
	(Lat. ⁰ N/ long. ⁰ E)	wind speed (Kmph)	disturbance	
14.06.23/1430	21.9/66.5	140-150 Gusting To 165	Very Severe Cyclonic Storm	
14.06.23/1730	22.0/66.7	135-145 Gusting To 160	Very Severe Cyclonic Storm	
14.06.23/2330	22.3/67.1	135-145 Gusting To 160	Very Severe Cyclonic Storm	
15.06.23/0530	22.7/67.5	130-140 Gusting To 155	Very Severe Cyclonic Storm	
15.06.23/1130	23.2/68.1	125-135 Gusting To 150	Very Severe Cyclonic Storm	
15.06.23/2330	23.8/69.0	105-115 Gusting To 125	Severe Cyclonic Storm	
16.06.23/1130	24.4/70.1	70-80 Gusting To 90	Cyclonic Storm	
16.06.23/2330	24.9/71.3	40-50 Gusting To 60	Depression	
17.06.23/1130	25.4/72.7	20-30 Gusting To 50	Well Marked Low Pressure Area	

(i) Heavy Rainfall warning:

- Light to moderate rainfall at most places with heavy to extremely heavy rainfall at isolated places very likely over Kachchh, Devbhumi Dwarka, Porbandar, Jamnagar, Rajkot, Junagarh and Morbi districts of Saurashtra & Kutch on 14thJune.
- The intensity of rainfall would increase with heavy to very heavy rainfall at a few places and extremely heavy falls at isolated places very likely over Kachchh, Devbhumi Dwarka & Jamnagar and heavy to very heavy rainfall at a few places over Porbandar, Rajkot, Morbi & Junagarh districts of Gujarat and Isolated heavy to very heavy rainfall is very likely over remaining districts of Saurashtra and north Gujarat region on 15th June.
- Light to moderate rainfall at most places with heavy to extremely heavy rainfall at isolated places very likely over north Gujarat and adjoining south Rajasthan on 16th and southeast Rajasthan & adjoining North Gujarat region on 17th June.

(ii) Wind warning:

Northeast Arabian Sea: Gale wind speed reaching 140-150 kmph gusting to 165 kmph prevailing over the region likely to decrease becoming 125-135 kmph gusting 150 kmph during 15th morning to evening. It would weaken gradually further more thereafter becoming squally wind speed reaching 45-55 kmph gusting to 65 kmph by 16th morning.

Eastcentral Arabian Sea: Gale wind speed reaching 70-80 kmph gusting to 90 kmph is prevailing and would become squally wind speed reaching 50-60 kmph gusting to 70 kmph from 15th morning for subsequent 12 hours.

Adjoining Areas of westcentral & northwest Arabian Sea: Squally wind speed reaching 45-55 kmph gusting to 65 kmph is likely to prevail on 14th June.

Wind warning along & off Saurashtra & Kutch coasts (Kachchh, Devbhumi Dwarka, Porbandar, Jamnagar, Rajkot, Junagarh and Morbi districts) including Gulf of Kutch:

- Gale wind speed reaching 65-75 kmph gusting to 85 kmph will prevail along & off Porbandar & Devbhoomi Dwarka district coasts from forenoon of today, the 14th June.
- It would gradually increase becoming gale wind speed reaching 125-135 kmph gusting to 150 kmph during 15th forenoon to night along & off Kachchh, Devbhumi Dwarka, Porbandar, Jamnagar, Rajkot, Junagarh and Morbi districts. Thereafter, it would decrease gradually becoming 85-95 kmph gusting to 105 kmph over Kachchh and adjoining districts of Saurashtra & Kutch by 16th early morning and squally wind speed reaching 50-60 kmph gusting to 70 kmph by 16th afternoon.
- Squally wind speed reaching 55-65 kmph gusting to 75 kmph very likely to prevail along & off remaining districts of Saurashtra coast on 14th & 15th June.

Wind Warning for South Rajasthan

• Squally wind speed reaching 45-55 kmph gusting to 65 kmph is likely over South Rajasthan during 16th noon to evening and 35-45 kmph gusting to 55 kmph till mid-night of 16th June.

(iii) Sea condition

Sea condition will be phenomenal over northeast Arabian Sea till 15th evening and rough to very rough over adjoining eastcentral Arabian Sea during the same period.

Along & off Saurashtra& Kutch coasts:

Sea condition is likely to be very rough till 14th evening and high to phenomenal thereafter till 15th June evening and would improve thereafter.

(iv) Storm Surge Warning (Kachchh, Devbhumi Dwarka, Porbandar, Jamnagarh and Morbi districts)

Storm surge of about 2 -3 m above the astronomical tide is likely to inundate the low lying areas of above districts during the time of landfall. The astronomical tides along these districts could be upto 3-6 meters in different places.

(v) Damage expected over Kachchh, Devbhumi Dwarka, Porbandar, Jamnagar, Morbi & Junagarh & Rajkot districts of Gujarat on 15th June:

- > Total destruction of thatched houses/ extensive damage to kutcha houses. Some damage to Pucca houses.
- > Potential threat from flying objects.
- > Bending/uprooting of power and communication poles.
- ➤ Major damage to Kutcha and Pucca roads. Flooding of escape routes. Disruption of railways, overhead power lines and signalling systems.
- ➤ Widespread damage to standing crops, plantations, orchards, falling of green coconuts and tearing of palm fronds. Blowing down of bushy trees like mango.
- > Small boats, country crafts may get detached from moorings.
- ➤ Visibility severely affected due to salt spray.


(vi) Fishermen Warning & Action Suggested (Kachchh, Devbhumi Dwarka, Porbandar, Jamnagar, Rajkot, Junagarh and Morbi districts) and for Offshore & Onshore Industries (Graphics Attached):

- Total suspension of fishing operations over eastcentral and adjoining Westcentral Arabian Sea till 15th June and over northeast Arabian Sea during 14th -15th June
- Those out at sea are advised to return to coast.
- > Judicious regulation of offshore and onshore activities.
- Ports along the west coast of India may take necessary precautions.
- ➤ Naval base operations may maintain necessary precautions.
- Movement in motor boats and small ships all & off these coasts to be avoided.
- Mobilise evacuation from coastal areas of Saurashtra and Kutch (Kachchh, Devbhumi Dwarka, Porbandar, Jamnagar, Rajkot, Junagarh and Morbi districts).
- > Judicious regulation of rail and road traffic.
- > People in affected areas to remain indoors.
- > Tourism activities may be restricted over these areas.
- Preparatory actions before the cyclones.

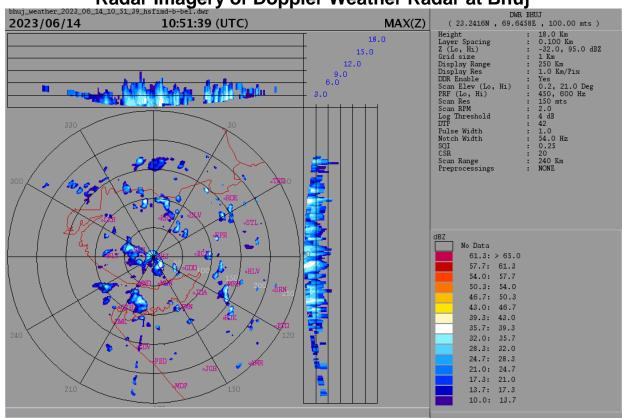
The system is under continuous surveillance and the next message will be issued at 2030 hours IST of today, the 14th June, 2023.

(Ananda Kumar Das) Scientist F, Cyclone Warning Division, New Delhi

Copy to: ACWC Kolkata/ ACWC Chennai/ CWC Bhubaneswar/CWC Visakhapatnam/CWC Ahmedabad/ MO Port Blair/MC Raipur/MC Bhopal/MC Hyderabad/RMC Nagpur LEGEND: Heavy Rainfall: 64.5 to 115.5mm, Very Heavy Rainfall: 115.6 to 204.4mm Most Places: more than 76% of total stations, Isolated Places: Less than 25% of total

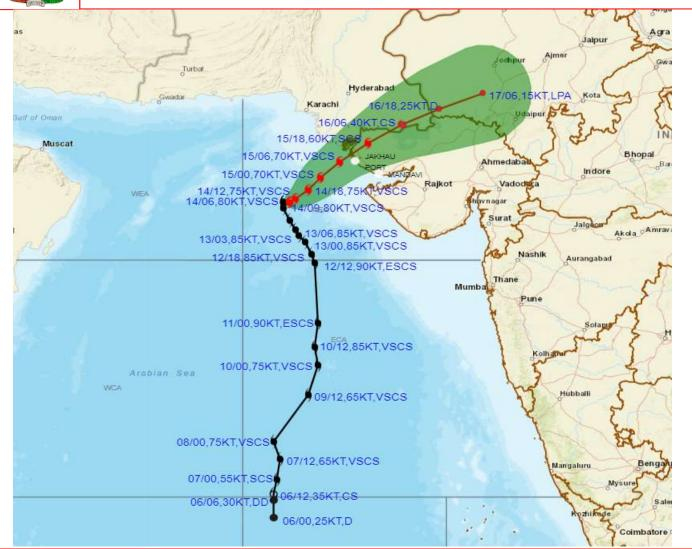


Radar Imagery of Doppler Weather Radar at Bhuj





OBSERVED AND FORECAST TRACK ALONGWITH CONE OF UNCERTAINITY OF VERY SEVERE CYCLONIC STORM "BIPARJOY" OVER NORTHEAST ARABIAN SEA BASED ON 0900 UTC (1430 IST) OF 14TH JUNE 2023.



DATE/TIME IN UTC IST=UTC + 0530

L: LOW PRESSURE AREA

WML: WELL MARKED LOW PRESSURE AREA

D: DEPRESSION (17-27 KT)


DD: DEEP DEPRESSION (28-33 KT) CS: CYCLONIC STORM (34-47 KT)

SCS: SEVERE CYCLONIC STORM (48-63KT)

VSCS: VERY SEVERE CYCLONIC STORM (64-89 KT)

ESCS: EXTREMELY SEVERE CYCLONIC STORM (90-119 KT)

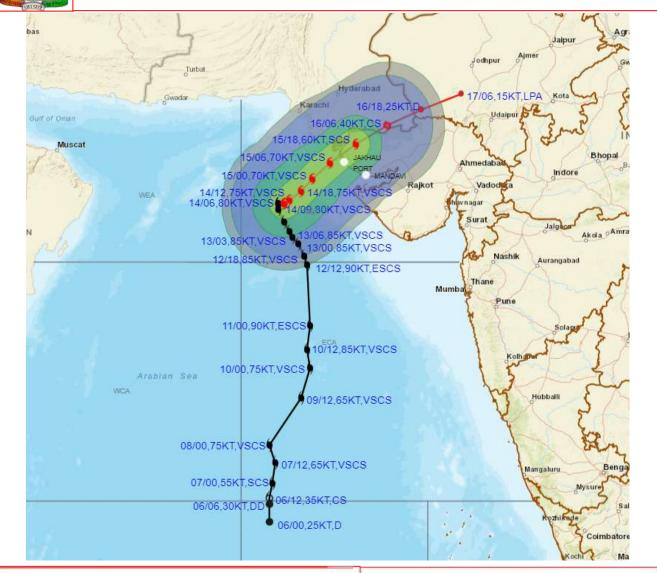
Sucs: SUPER CYCLONIC STORM P 120 KT)



Forecast	DISTANCE(KM) AND DIRECTION FROM STATIONS				
Date and Time	PORBANDAR	DWARKA	JAKHAU PORT	NALIYA	KARACHI AIRPORT
15.06.23/0600	240, NW	140, NW	60, W	80, W	220, SSE
16.06.23/0600	310, N	250, NNE	210, NE	190, NE	310, E
17.06.23/0600	520, NE	500, NE	480, ENE	460, ENE	560, E



OBSERVED AND FORECAST TRACK ALONGWITH QUADRANT WIND DISTRIBUTION OF VERY SEVERE CYCLONIC STORM "BIPARJOY" OVER NORTHEAST ARABIAN SEA BASED ON 0900 UTC (1430 IST) OF 14TH JUNE 2023.



DATE/TIME IN UTC
IST=UTC + 0530
L: LOW PRESSURE AREA
WML: WELL MARKED LOW PRESSURE AREA
D: DEPRESSION (17-27 KT)
DD: DEEP DEPRESSION (28-33 KT)
CS: CYCLONIC STORM (34-47 KT)
SCS: SEVERE CYCLONIC STORM (48-63KT)

VSCS: VERY SEVERE CYCLONIC STORM (64-89 KT) ESCS: EXTREMELY SEVERE CYCLONIC STORM (90-119 KT)

SuCS: SUPER CYCLONIC STORM @ 120 KT)

•	LESS	THAN	34	KT
6	34.47	KT		

9 34-47 KT 9 ≥ 48 KT OBSERVED TRACK

FORECAST TRACK
CONE OF UNCERTAINTY

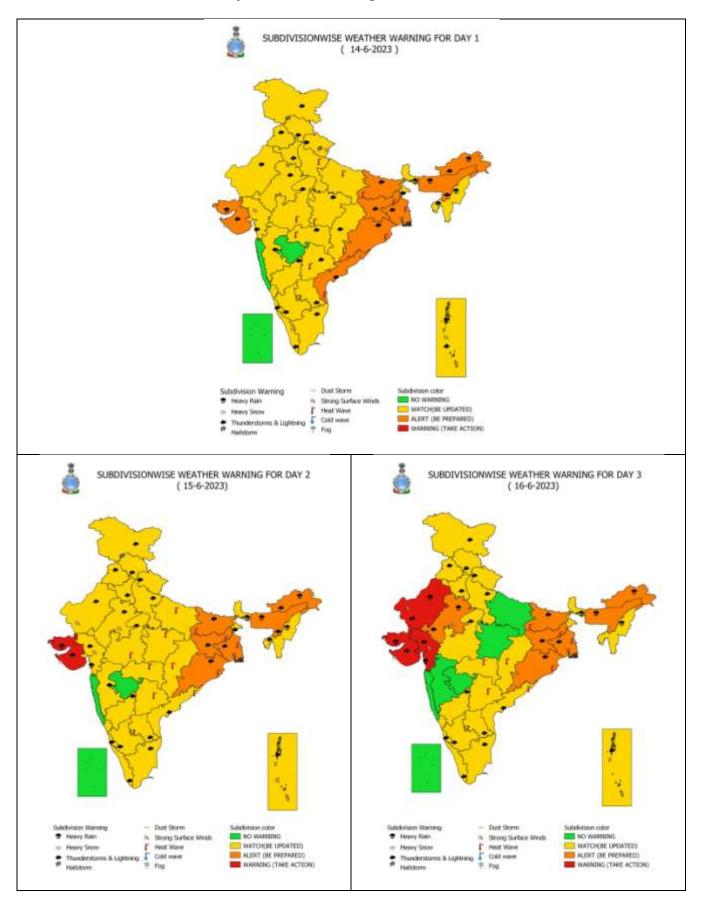
AREA OF MAXIMUM SUSTAINED WIND SPEED:

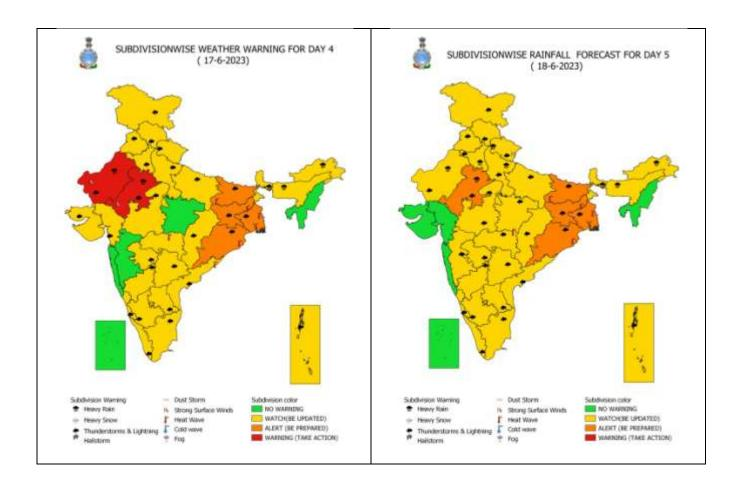
28-33 KT (52-61 KMPH) 34-49 KT (62-91 KMPH) 50-63 KT (92-117 KMPH) ≥ 64 KT (≥118 KMPH)

IMPACT	OVER	THE	CEA

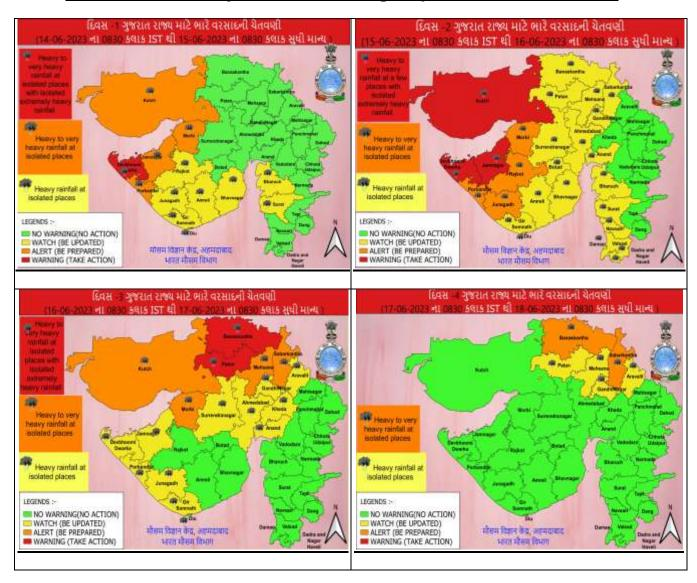
MSW (knot/kmph)	Impact	Action
28-33 (52-61)	Very rough seas	Total suspension of fishing operations
34-49 (62-91)	High to very high seas	Total suspension of fishing operations
50-63 (92-117)	Very high seas	Total suspension of fishing operations
≥ 64 (≥118)	Phenomenal	Total suspension of fishing operations

All India Heavy Rainfall Warning for 14th to 16th June 2023

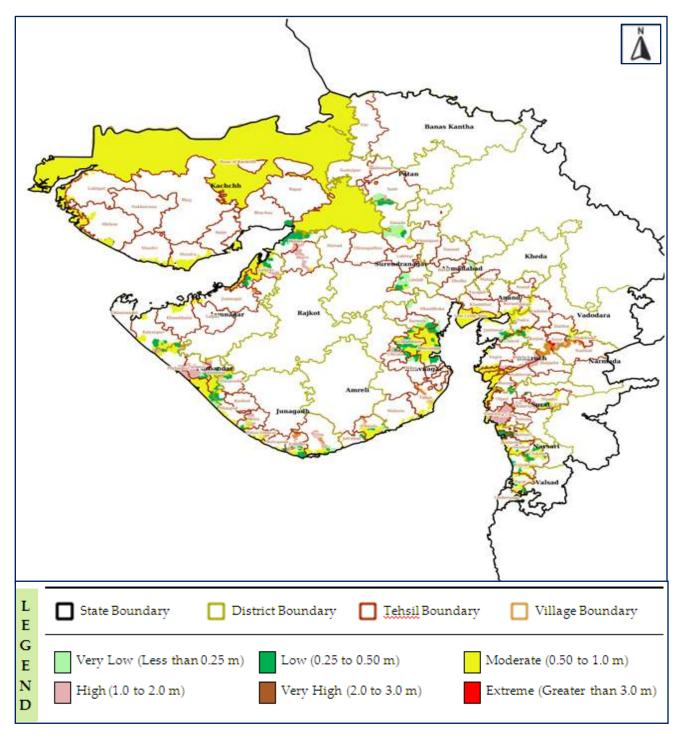




District-wise Heavy Rainfall Warning Maps for 15th to 17th June

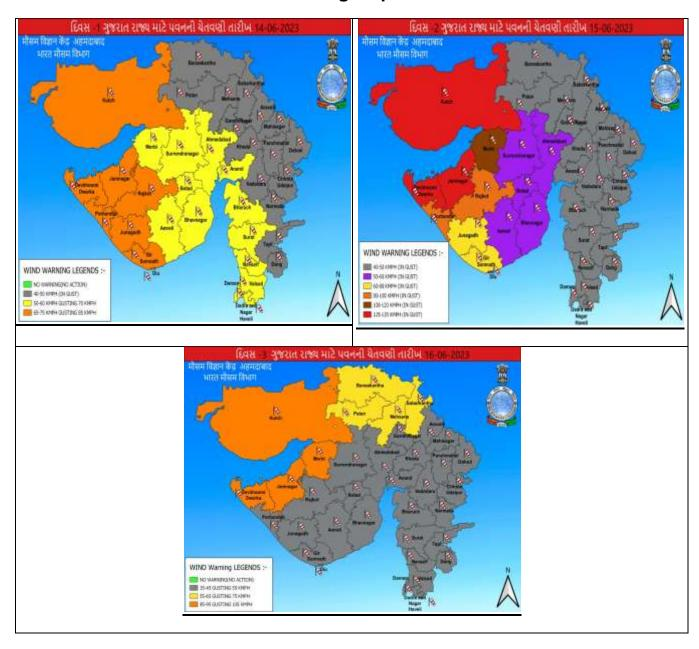


Cyclone Biparjoy Flood Hazard Map (Tehsil-wise) on 15th June – Flood Depth

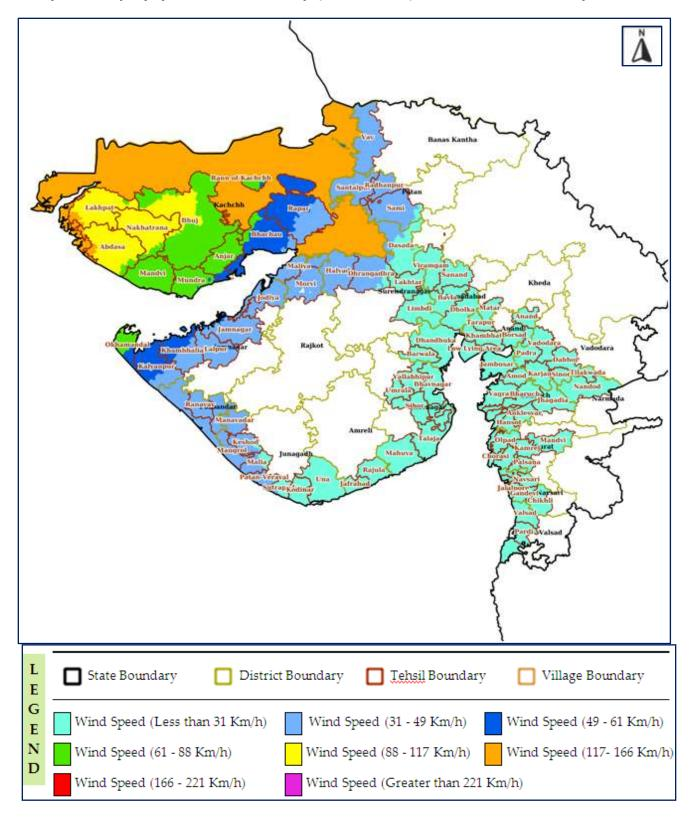


The list of affected villages with corresponding estimated wind speed, flood level and surge height can be seen in the Web-DCRA & DSS Application (https://webdcra.ncrmp.gov.in/). The concerned States/UTs can generate and download the list of affected villages through the distinct Tab named 'Affected Villages' under MOST AFFECTED DISTRICTS panel at right bottom provided in Real Time Cyclone Impact Forecasting dashboard of the Web-DCRA & DSS Application.

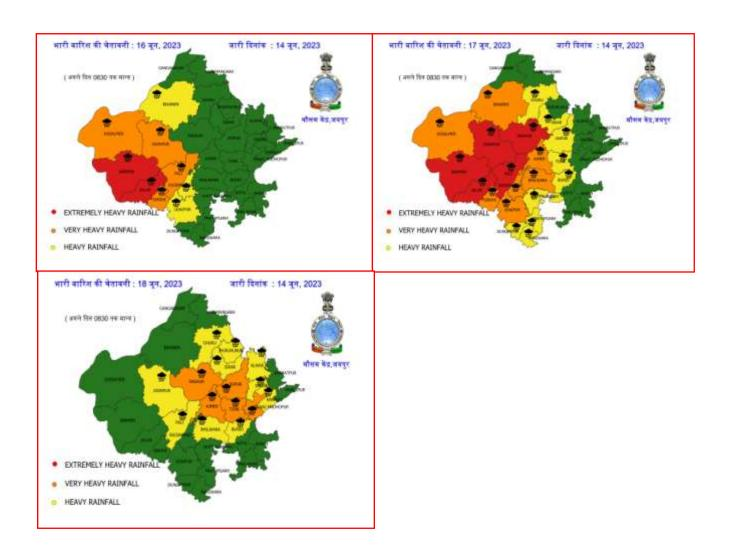
District-wise Wind Warning Maps for 14th to 16th June



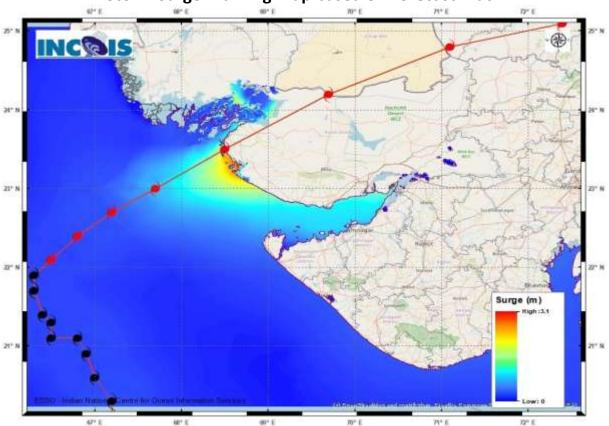
Cyclone Biparjoy Wind Hazard Map (Tehsil-wise) on 15th June - Wind Speeds



<u>District-wise Heavy Rainfall Warning Maps for 16th, 17th and 18th June for Rajasthan</u>



Storm Surge Warning Map based on Forecast Track



Astronomical Tide on 15 th June 2023				
Station	Time (IST)	Height (m)		
Porbandar	09:37	2.61		
Navlakhi	13:38	7.54		
OKHA	11:36	3.74		
DEENDAYAL PORT (KANDLA)	13:02	6.79		

